
**Montezuma Castle and Tuzigoot National Monuments** 





### Welcome To The Monuments Of The Verde Valley

The Verde Valley, lying under the spectacular pine-clad cliffs of the Mogollon Rim of central Arizona, forms an immense biological transition between desert, grassland and forest vegetation zones.

As the seasons change, this endangered riparian or streamside habitat of the Verde River serves as a migration corridor for many animals traveling from summer to winter ranges in the south. But for thousands of years, the Verde Valley was also a haven for the movement of people, providing the food and water all life needs for survival.

The National Monuments of the Verde Valley - Montezuma Castle, Montezuma Well and Tuzigoot - protect and interpret the legacy of the Sinagua, an Ancestral Pueblo people who flourished in the area for centuries, long before Columbus claimed to have discovered this New World.

Montezuma Castle has been described as the best preserved and most dramatic cliff dwelling in the United States. Montezuma Well is a natural limestone sinkhole with prehistoric sites and several animal species found nowhere else in the world. Tuzigoot is the remains of a 110-room pueblo perched on a high ridge with a panoramic view of the Verde River.

Today's visitors marvel at the well-preserved Sinagua dwellings, but also allow some time to experience the oasis of the riparian area. As the seasons change, we invite you to - ENJOY!

— Kathy M. Davis, Superintendent

# **Echoes from the Past**

DISCOVERING THE 10,000 YEAR LEGACY OF PEOPLE IN THE VERDE VALLEY

visit to Montezuma Montezuma Well and Tuzigoot National Monuments provokes many questions. Why did they live here? Where did they go? And, perhaps most importantly, how did they live in this land of seemingly harsh contrasts: hot and arid in the summer, cool in the winter?

For at least ten thousand years, the Verde Valley has been a corridor of movement as people followed the seasonal migrations of big game animals, raised their families and utilized the natural resources of the land. Today people flock to Northern Arizona, both to live and to play, precisely because of this variable climate. Whether escaping the even colder northern latitudes in the winter or the oppressive heat to the south in the summer, the Verde Valley still stands as a migration corridor for people from all over the world. But the valley we experience

continued on page 4



For over 100 years, the prehistoric village sites in the Verde Valley have drawn tourists from around the world. But who were these ancient Sinagua? How did they survive in such a harsh climate? And why did they abandon their homes after so many years? These are questions that have fascinated visitors such as these soldiers and their families from Fort Verde out for a picnic to Montezuma Castle in the late 1800's. Even today, despite all that archeology can tell us, the legacy of these ancient people continues to capture our imaginations.

NPS Photo

### CONTENTS

What You Need to Know Montezuma Castle Montezuma Well

The Tree with the White Bark Area Map & Things to Do

Will We See A Rattlesnake? **Turtles in Trouble** 

Western National Parks Association 11

## **GENERAL INFORMATION**



National Park Service
U.S. Department of the Interior

Montezuma Castle & Tuzigoot National Monuments

Website

www.nps.gov/moca

www.nps.gov/tuzi

### Superintendent

Kathy M. Davis

### **Mailing Address**

PO Box 219 Camp Verde, AZ 86322

### **Park Headquarters**

(928) 567-5276 fx: (928) 567-3597

### Email

moca\_administration@nps.gov

#### **Montezuma Castle**

2800 Montezuma Castle Rd Camp Verde, AZ 86322 (928)567-3322

### Montezuma Well

5525 Beaver Creek Rd Rimrock, AZ 86335 (928) 567-4521

### **Tuzigoot**

25 W. Tuzigoot Rd Clarkdale, AZ 86324 (928) 634-5564

### **Hours of Operation (Closed Christmas Day)**

September - May: Daily 8am - 5pm June - August: Daily 8am - 6pm

### Ranger Programs

Ranger programs are offered twice daily at Montezuma Castle and as staffing allows at both Tuzigoot and Montezuma Well. These programs range in length from 20 minutes to an hour and cover topics including archeology, Sinagua culture and the geology/biology of the Verde Valley. Ask a ranger at the park visitor center for details on times and locations of these programs.

Education programs and classroom presentations are also available to local and visiting school groups. Call Ranger Paul Ollig at (928)567-3322 x30, or email (Paul\_Ollig@nps.gov) for more information and scheduling.

### Accessibility

The National Parks and Monuments are areas of great beauty and significance, set aside for all to enjoy. Ask a Ranger if there is any question or concerns about accessibility. Audio cassettes and text in Braille are available. More details about trails and the Visitor Centers are available under individual Monument descriptions.

### **VIP Program**

Our volunteers are priceless! The National Park Service's "Volunteers in Parks" program gives the public an opportunity to share knowledge and experience. Call 928-567-3322, ext. 30

# If You Love Wild Animals, DON'T FEED THEM!

They look adorable but remember squirrels and other wild animals can bite! Wild animals can become aggressive if they are accustomed to humans and human food. Feeding them also decreases their chances of surviving the winter. Please enjoy wild animals from a safe distance.

Rock Squirrel have been cavorting on ledges and begging for food since the Sinagua were here! Please don't feed them; they can bite and may transmit diseases, such as rabies or bubonic plague.

### **Protect your Monuments**

- The arid desert landscape is very fragile and wildfires are a real danger. Smoking is permitted in designated areas only.
- All the Monuments are protecting archeological sites as well as natural resources. It is against the law to tamper with, deface or remove any artifact, plant, rock or other natural feature of the park.
- Hiking off the trails can damage the soil crust — a living groundcover of lichens, mosses and other organisms.
- Off-road parking or driving is prohibited.
- Pets on a short leash are allowed on the trails but must be carried into
   Visitor Centers. Do not leave pets in a vehicle during warm weather. Please clean up after your pet.
- Camping is prohibited in all areas of the Monuments.
- Bicycles, skateboards and any motorized vehicle other than wheelchairs are not permitted on the trails.
- Gas stoves are permitted only at the Montezuma Well picnic area. No ash producing fires are allowed in the Monuments.
- Please help with trash removal and use the waste receptacles. We have an active recycling program for aluminum cans and plastic bottles, with designated blue receptacles.

### **Protect Yourself**

- Remember to drink lots of water, use sunscreen and wear a hat! If you feel thirsty you are already on the way to being dehydrated. Be prepared with appropriate footwear and clothing for temperatures that can exceed 100 degrees in the summer and below freezing in the winter.
- Please stay on the path. Rattlesnakes live here although they are rarely sighted.
- Handrails are there for your safety; please do not go past them. Rock surfaces can be slippery; please stay away from any cliff edge.



Pinacate beetles are a commonly seen throughout the Verde Valley any time

of the year. When alarmed this large ground beetle will stick its abdomen into the air and do a headstand. This comical behavior allows the insect to

spray whatever is threatening it with a very malodorous chemical from its rear end. Hence, the reason

for this beetle's more commonly used name: "stink bug".

### Park Entrance Fees and Passes

<u>Daily Entrance Fees for Montezuma Castle or Tuzigoot</u>:

\$5 per adult (16 & over) Children FREE (under 16)

Combined Fees for Montezuma Castle AND Tuzigoot:

\$8 per adult (16 & over) Children FREE (under 16)



### Annual Pass:

\$80

Grants access to all federal fee areas in the U.S. (with some exceptions), including all 391 national parks and monuments, for twelve months from date of purchase.

### SENIOR PASS:

\$10

A one-time fee grants access to all federal fee areas in the U.S. (with some exceptions). For US citizens or permanent residents 62 years of age or older.

ACCESS PASS: FREE Grants access to all federal fee areas in the U.S. (with some exceptions) for permanently

disabled US citizens or permanent residents.

# MONTEZUMA CASTLE

It is not a castle — although there is a great magnificence to this prehistoric American Indian structure — and the Aztec emperor Moctezuma II was never here; the Castle was abandoned at least a century before he was born!



People traveling along Beaver Creek would have had this first glimpse of Montezuma Castle, a prehistoric cliff dwelling 100 feet above the floodplain. Montezuma Castle was part of a large, extended community; there are sites approximately every mile and a half along Verde Valley waterways.

ising 100 feet above the Beaver Creek floodplain, Montezuma Castle is a testimony to the resilience and innovations of a people called the "Sinagua," named after the Spanish term for the San Francisco Peaks, the "Sierra Sin Agua" -"the mountain without water."

Montezuma Castle is one of the best-preserved cliff dwellings in the United States. It is 90 percent original despite years of unauthorized excavation, visitation and even one attempt to blow apart a wall to collect artifacts.

### **Origins**

Montezuma Castle was not an isolated structure where people lived generation after generation, having little contact with neighbors. The Castle instead was a small, but very dramatic, part of a large community of people spread up and down the waterways of the Verde Valley. As many as 6,000 to 8,000 people may have lived in the valley in small villages no more than two miles apart.

Montezuma Castle is located along Beaver Creek, possibly a final leg in a major prehistoric trade route from northern Arizona. People following this trail were seeking copper, salt, cotton, argillite and other minerals.

Were the residents of Montezuma Castle keeping watch on traders or other visitors entering the area, or was it simply a very nice place to live? No one really knows.

### The Castle

Montezuma Castle is built into a deep alcove with masonry rooms added in phases. A thick, substantial roof of sycamore beams, reeds, grasses and clay often served as the floor of the next room built on top. Entrance to most areas was usually from a hole in the roof; a ladder made access easier.

The 19 rooms could have housed 35 to 50 people, conserving precious farmland near the creek. Around the corner was "Castle A," a site with 45 to 50 rooms that also hugged the limestone cliff. These people were certainly related, sharing food, land, friendships; all ties that bind a community.

There is little evidence of conflict or warfare but perhaps people felt more secure living in the Castle. The series of ladders used to climb to the site could be pulled in for the night and there is a panoramic view of the river and valley from the top parapet level. A small ruin above the Castle, on the top of the cliff, allows views of the entire countryside; a sentry would have advance warning of anyone entering the area.

Just as important — the Castle is simply

a wonderful place to live in all seasons. It is cool in the summer and warm in the winter. The higher elevation gives some relief from biting mosquitoes, juniper gnats and other pesky vermin. Daily activities, such as processing food, were done on the roof, and most areas have an inspiring creekfront

### Moving Away

Starting around 1380 to 1400, the Sinagua began moving from the area, probably joining relatives in large pueblos to the east. As more explanations are offered for their departure, more questions arise. Stress factors may have included prolonged drought, disease, and nutrient-depleted soil from growing corn.

The departure from Montezuma Castle and surrounding ancestral lands had to have been very emotional. The ties to the land were over centuries and generations — the decision to leave could only have been out of necessity.

### The "Halls of Montezuma"

In 1874, some of the first Euro-American explorers to see Montezuma Castle were veterans of the Mexican-American War (1846-1848). When they entered the Verde Valley and saw the great cliff dwellings and large pueblos with standing walls, they didn't believe the local indigenous people had the knowledge or ability to construct such imposing structures, and so attributed them to the Aztecs, whose magnificent ruins they had seen in Mexico.

A popular Marine marching song of the time referred to the "Halls of Montezuma," or, Mexico City, center of the Aztec world. Inspired, the veterans felt the Aztec king had to have been somehow involved! Once Montezuma Castle was recorded on early maps, the name was accepted.

When Fort Verde was established to subdue and round up the Yavapai and Apache people, a popular outing for officers and enlisted men was to visit "The Castle." Depending on the perspective, the Castle was either a site to preserve—or a treasure chest full of curiosities to take home.

Very few original artifacts remained in 1906 when President Teddy Roosevelt declared Montezuma Castle a National Monument, but protection of the structure for future generations was assured.

In 1933, "Castle A" was excavated, uncovering a wealth of information and artifacts that expanded our knowledge of the Sinagua. The Visitor Center displays at Tuzigoot and Montezuma Castle showcase this culture; a legacy that did not disappear but is still alive with the Pueblo people of today.

5th FLOOR

4th FLOOR

3rd FLOOR

2nd FLOOR

Ist FLOOR

By Anne Worthington National Park Guide

This cutaway diagram

of the Castle was

constructed.

shows how the interior



Left: A view of one of two entryways to Montezuma Castle. Residents would have entered through the door and then used ladders to go from room to room. Montezuma Castle is noted for its "T-shaped door," a style favored by Ancestral Puebloan people in the Four Corners area but not found in central Arizona. No one knows the purpose for this design – did the Sinagua just like the way it looked or did the shape have a function?

Photo by Skip Larson



NPS photo

The south-facing limestone cliffs and proximity to Beaver Creek, a year-round source of water, made the site of Montezuma Castle National Monument an ideal location for establishing an agriculturally-based village. Evidence unearthed here suggests over 250 people lived and worked beneath these cliffs nearly 1,000 years ago, dependent upon the constant supply of water for cultivating their fields of corn, beans, squash and cotton.

Echoes from the Past: continued from page 1

today is very different from what earlier inhabitants saw.

Northern Arizona was once much cooler and moist and the open range flowed with the deep, thick grasses favored by now extinct large mammals such as camel, giant elk, mammoths and other big game animals. The earliest human inhabitants of the Southwest, the Paleoindians, killed these massive creatures with a distinctive stone spear tip termed the Clovis point, and at least 16 of these extremely rare tools have been identified in the Verde Valley.

### The Birth of Agriculture

Over the millennia, the climate gradually changed and the vast grasslands disappeared along with the large animals that once supplied families with food, clothing and other needs. People had to broaden their reliance on other available plants and animals as well as develop and strengthen a network of alliances. Besides creating a market to exchange minerals, textiles, jewelry and other resources, such commerce also provided a mechanism to share new technologies and ideas while extending family and social ties.

This interaction with people from what is now Mexico introduced changes that forever altered life in the Southwest. A new idea challenged thousands of years of a sustainable hunting and gathering lifestyle and revolutionized the way people interacted with and transformed the land: agriculture.

Two warm weather plants native to Mesoamerica, corn and cotton, were hybridized over the centuries and traded into the desert southwest, gradually adapting to the short, arid growing season of northern Arizona. When properly tended and stored, corn, beans and squash provided a nutritious year-around source of food. People never gave up supplementing their diets with animals and native plants, but as larger game became increasingly scarce, the great hunts of the past were no longer a guaranteed method of survival.

Agriculture also changed the way human society was organized after thousands of years of hunting and gathering. Corn must be planted and tended by people and cannot survive as a wild plant. Accomplishing this required larger communities, enabling people to pool resources and provide the labor needed to weed their crops and process the harvest, not to mention enjoy new social and family connections.

The earliest dwellings in these communities were partially excavated into the ground with a roof of timber, brush, and clay. By A.D. 600, small settlements of these pithouses ringed the periphery of the Verde Valley and scattered along the waterways. One such dwelling, the "Pithouse Ruin," can be seen at Montezuma Well.

About the same time, durable pottery

vessels for cooking and storage were first utilized, since fragile clay pots are impractical for nomadic people who are constantly on the move. Weaving technology, based on spinning cotton fiber into a thread and using a loom, traveled up the large river valleys from Mexico and was quickly mastered by the people of the Verde Valley.

Five hundred years later, around A.D. 1100, people were constructing pueblos - solid masonry structures

with mud-plastered walls. They also made distinctive polished ceramics and produced some of the finest textiles in the Southwest. Archeologists refer to these people as the Sinagua (Spanish for "without water"), one of several groups of people in north and central Arizona that shared basic core cultural concepts.

### What's In a Name?

Visitors to the Southwest encounter many names associated with these prehistoric American Indian cultural groups. Names such as Anasazi, Chaco, and Mesa Verde tend to be more familiar. But these groups encompass only a tiny portion of the prehistoric Southwestern cultures, which also included the Kayenta, Salado, Hohokam and the Sinagua. However, they are not the names these people gave themselves, but rather were coined by archeologists in the last century in an attempt to define and describe groups of people who interacted with extensive trade connections, practiced similar lifeways, engaged in agriculture and shared religious concepts and practices.

In 1916, Dr. Harold S Colton, founder of the Museum of Northern Arizona in Flagstaff, began extensive archeological surveys of central and northern Arizona. He was the first to recognize that the distribution of various pottery types reflected different cultural groups. Dr. Colton made an observation that "pottery equals people" and on this basis named prehistoric cultural areas using geographic terms: Mesa Verde, Chaco, Mogollon. Within those areas he recognized even more localized groups: Salado, Sinagua, and Prescott. Dr. Colton called the early people of the Flagstaff and Verde Valley areas "Sinagua" after the name early Spanish explorers gave the San Francisco Peaks in Flagstaff: the 'Sierra Sin Agua", or "mountain without water".

Chances are, since these cultures possessed no written language, we will never learn what these people called themselves. However, speaking to their descendents can give us tantalizing clues to their identities. The Hopi people of northeast Arizona, descendants of those we call Sinagua, refer to their ancestors as the *Hisatsinom*, or "the ancient people."

As researchers have learned more about the relationships of prehistoric groups to modern Indian cultures, the term "Ancestral Pueblo" is being more frequently used and is a name preferred by the modern Pueblo people. It is also a way to recognize that even though these people of the past had their own unique cultures, they also shared core values that united them into

a larger Pueblo cultural tradition. These concepts, such as a focus on corn, clan social structures, ceremonial societies, kivas for religious structures, the katsina religion and pueblo architecture are still vital to the modern Pueblo people of Arizona and New Mexico.

The contributions of the *Hisatsinom* continue to be manifest in the arts, crafts, ceremonies and practices of Pueblo people today, strengthening a deep connection with the past and preserving this traditional knowledge for future generations.

### They Did Not Disappear!

Many theories have been proposed for why the Sinagua abandoned their homes in the Verde Valley to move to larger pueblos in the north and east. The great trade networks, in place for centuries, disappeared, ending commercial and social contact between people. A prolonged period of drought starting in A.D. 1380 made farming a challenge in areas away from perennial waterways. Disease, conflict and depletion of resources may have been factors. The Hopi people of today say it was a migration of their ancestors; preordained to fulfill a covenant with one of their most important spiritual beings, and they stress the fact that they did not disappear. They are still very much here.

Whatever the reason for their departure, one thing remains true to this day: the Verde Valley is never completely without people. The ancestors of today's Yavapai and Apache people became caretakers of the land after the great Sinaguan exodus. In fact, their descendants continue to live within sight of one of the most recognizable and enduring symbols of the ancient Sinagua, Montezuma Castle.

#### Echoes of the Past

A visit to Montezuma Castle, Montezuma Well or Tuzigoot National Monuments is more than simply an occasion to see some impressive ruins, or a chance to take a short break during the long drive to the Grand Canyon. It is an opportunity to glimpse a 10,000 year story of the ingenuity and perseverance of a people skilled at adapting to an ever changing, and often unforgiving landscape. It is a time to listen to the echoes of a past filled with change and struggle, fear and hope, and perhaps learn a little about how we might cope with these challenges in our own lives. And it is a chance to discover the enduring legacy of a people who, like millions of us today, called northern Arizona home.

By Anne Worthington National Park Guide

Frank Pinkley, one of the first employees of Montezuma Castle National Monument, supervised and documented much of the restoration work accomplished between 1923 and 1925 to preserve the legacy of the Sinagua in the park.

NPS photo

# MONTEZUMA WELL

# A Natural Oasis

As seasons change, flocks of migratory green-winged teals and mallard ducks rest briefly on the surface of Montezuma Well. Muskrats, pond sliders and Sonoran mud turtles ply through the thick beds of brown-green algae that flourish through the year. This unique refuge is like no other on Earth...

### EN STANGER STA

This natural limestone sinkhole offers a unique setting as you experience the contrast of two distinct life zones along the one-third mile trail. The Well rim, like most of the area nearby, is a high desert life zone. The riparian area along Beaver Creek creates a yellow and green ribbon of lush growth through this semi-arid countryside.

The perennial flow of this spring-fed stream together with water from Montezuma Well and its irrigation canal truly creates a natural and soothing haven for visitors.

to form. The passage of time and the force of water carved a cavern larger and larger until, about 11,000 years ago, the roof of one of these caverns gradually crumbled forming Montezuma Well.

### **Underwater Chain Of Life**

Water entering Montezuma Well is at a constant 74 degrees with a flow of over 1,400,000 gallons a day. As the water passes through limestone it collects high amounts of dissolved carbon dioxide nearly 100 times higher than most natural aquatic environments.

algae through appendages below their mouths.

Leeches, living by day in the bottom sediments of the well, rise at night and, searching with sensory hairs on their bodies, gulp large quantities of the small amphipods. Night-swimming water scorpions also make evening meals of the shrimp-like creatures.

With the first light of day, these creatures sink back to the depths of the Well until sunset, and the beginning of another cycle.

### The Mystery Of The Water

Scientists have not discovered the origin of the consistently warm water that feeds Montezuma Well. A current research topic with scientists from Northern Arizona University is trying to decipher where the water is coming from and from what level. Scientists have noted the flow rate from the Well rarely fluctuates — but the source deep in the earth's layers remains a mystery.

By Rex Vanderford National Park Ranger



Montezuma Well hosts a variety of wildlife but fish cannot survive in the waters; the carbon dioxide level is too high. Instead, several species found only in the depths of Montezuma Well have evolved, adding to the rich tapestry of this life zone in the Upper Sonoran Desert.

### Time And Water: The Birth Of Montezuma Well

The story of Montezuma Well began 12 million years ago, when this part of the Verde Valley was covered by a large shallow lake. Floating plants in this body of water caused dissolved limestone to form minute crystals which slowly sank to the bottom, accumulating into thick layers of soft limestone rock.

About 2 million years ago the lake waters began disappearing. Underground streams started dissolving softer areas of the underground limestone and a cavern began

The high levels of CO, make Montezuma Well completely inhospitable to fish, despite the presence of oxygen in the water. In their absence, an aquatic community of unique species, each dependent on the other, has evolved. Four of these species are found nowhere else on the planet!

Algae, small floating plants, manufacture food from light energy and the rich supply of carbon dioxide in the water.

At night, a great feeding frenzy begins among the creatures who have adapted to this harsh aquatic environment. Amphipods, tiny shrimp-like animals, feed by combing

# "What's That Tree With the White Bark?"

### The Arizona Sycamore is a Highlight of Any Visit

hostly white trunks and spreading gnarled branches rise in stark contrast to the vivid hues of green along the riparian, or streamside, areas of the Verde Valley. The Arizona Sycamore, often reaching heights of 80 feet, is one of the most distinctive sights at Montezuma Castle and Montezuma Well. This member of the Plane Tree family once blanketed Arizona 63 million years ago when the climate was cool and moist. As the weather became drier these deciduous trees retreated to areas close to permanent water, such as the perennial riverways and canyon bottoms that bisect the state.

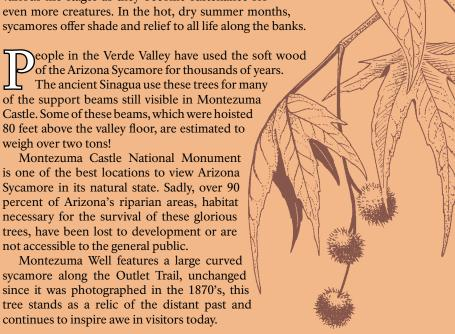
Some amazing adaptations help the Arizona Sycamore survive from seeding to old age, at least 200 years. Each fruit pod contains an average of 667 seeds with a protective coating designed to withstand seasonal flooding; the torrents of water reshaping the land, moving and depositing masses of rocks, earth and debris.

The roots of the young plant must be able to penetrate the rock-laden, compacted substrate. If torrential flooding scours the area, the seedlings may be left literally high and dry with roots that have to remain in moist soil to thrive. Once established, the trees help protect against erosion, capturing precious topsoil for other plant life.

The sycamore hosts a myriad of species native to Arizona. Large palmshaped leaves protect and shelter the many small birds using the waterways as a migration corridor. Woodpeckers and other burrowing animals nest in the spreading branches and insects go through various life stages as they become sustenance for even more creatures. In the hot, dry summer months, sycamores offer shade and relief to all life along the banks. eople in the Verde Valley have used the soft wood of the Arizona Sycamore for thousands of years.

80 feet above the valley floor, are estimated to weigh over two tons! Montezuma Castle National Monument is one of the best locations to view Arizona Sycamore in its natural state. Sadly, over 90 percent of Arizona's riparian areas, habitat necessary for the survival of these glorious trees, have been lost to development or are

not accessible to the general public. Montezuma Well features a large curved sycamore along the Outlet Trail, unchanged since it was photographed in the 1870's, this tree stands as a relic of the distant past and continues to inspire awe in visitors today.



### NATIONAL PARK SERVICE

See page 2 for a detailed description of these National Monuments and fees.

### Montezuma Castle National Monument

HOURS: 8am to 6pm (June - August); 8am to 5pm (Sept - May); 7 days a week (closed Christmas Day)

ADDRESS: 2800 Montezuma Castle Road,

Camp Verde AZ 86322

ADMISSION: fee; Interagency, Senior and Access

passes honored PHONE: 928-567-3322 WEB: WWW.nps.gov/moca

#### Montezuma Well

HOURS: 8am to 6pm (June - August); 8am to 5pm (Sept - May); 7 days a week (closed Christmas Day)

ADDRESS: 5525 Beaver Creek Road, Rimrock AZ 86335

ADMISSION: free PHONE: 928-567-4521 WEB: WWW.nps.gov/moca

### Tuzigoot National Monument

HOURS: 8am to 6pm (June - August); 8am to 5pm (Sept - May); 7 days a week (closed Christmas Day)

ADDRESS: 25 W. Tuzigoot Road, Clarkdale AZ 86324

ADMISSION: fee; Interagency, Senior and

Access passes honored PHONE: 928-634-5564 WEB: www.nps.gov/tuzi

### ARIZONA STATE PARKS

Website for all Arizona State Parks: www.azstateparks.com

#### Dead Horse State Park

Located on the Verde River near

Cottonwood. An excellent place for bird watching, hiking and recreating along the Verde River. Offers picnicking, full-facility camping, fishing, horseback riding, and mountain biking.

HOURS: Ranger Station - 8am to 5pm daily; Trails open: 8am to 5pm (Oct - Mar); 8am to 6pm (Apr); 8am to 8pm (May-Sep) campgrounds remain open.

ADDRESS: 675 Dead Horse Ranch Road, Cottonwood AZ 86326

ADMISSION: fee PHONE: 928-634-5283

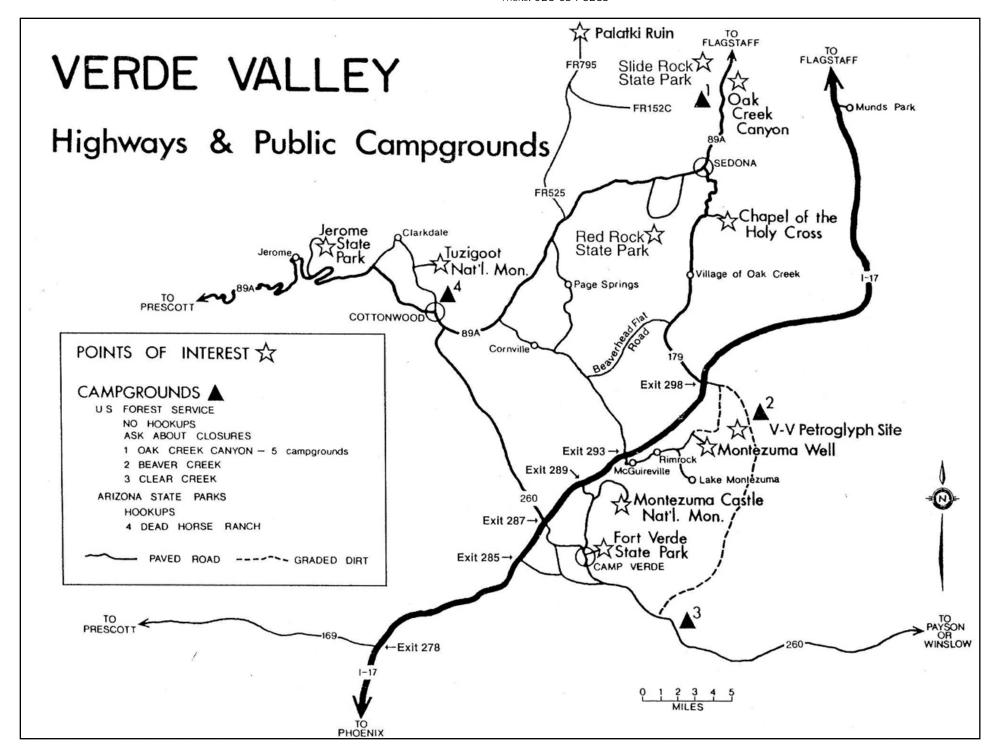
### Red Rock State Park

A nature preserve and environmental education center located a few miles south of Sedona. The picnic area and classrooms may be reserved for public or private functions. Designated hiking trails are available, but there is no swimming, wading or camping. Pets are not allowed in the park. There are many nature hikes, talks, and programs for children. Call for details.

HOURS: The Visitor Center is open 8am to 5pm. Trails are open 8am to 5pm (Oct–Mar); 8am to 6pm (April and Sept), 8am to 8pm (May - Aug).

ADDRESS: 4050 Red Rock Loop Rd., Sedona AZ 86339

ADMISSION: fee per car PHONE: 928-282-6907



### Slide Rock State Park

This park, in scenic Oak Creek Canyon, takes its name from the 30-foot water slide naturally worn into the rocks of the creek bed. There are opportunities for bird watching, fishing, hiking, and relaxing along the creek. Pets are allowed if on leash in most areas of the park, but not in the swimming areas.

HOURS: Day use only. 8am to 5pm ADDRESS: 6871 N. Highway 89A Sedona AZ 86339 (in Oak Creek Canyon).

ADMISSION: fee per car up to four adults. Call

for details PHONE: 928-282-3034



### Fort Verde State Historic Park

General Crook's US Army scouts and soldiers were stationed at Fort Verde in the late 1800s. Several original buildings still exist. Historic military living quarters are open to visitors and teach about life on the frontier. The museum located in the old headquarters buildings displays artifacts explaining the history and methods of frontier soldiering. HOURS: 8am to 5pm daily; closed Christmas

ADDRESS: 125 E. Hollamon Street, Camp Verde AZ 86322

ADMISSION: fee; children under 13 free

PHONE: 928-567-3275 web: www.azstateparks.com

#### Jerome State Historic Park

The mansion of James Douglas built in 1916 perches atop a hill overlooking the Verde Valley. The building once served as a hotel for mining officials as well as a private home. Displays feature local mining history.



HOURS: 8am to 5pm daily; closed Christmas Day

ADDRESS: 100 Douglas Road, Jerome AZ 86331

ADMISSION: fee PHONE: 928-282-5381

### ARIZONA GAME AND FISH

Page Springs Hatchery

This is Arizona's largest fish hatchery. A self-guided tour takes visitors through the main hatchery where rainbow and brown trout are raised to be released in waters throughout Arizona. There are two additional nature trails and some of the walk is along Oak Creek. The Page Springs Hatchery is also an Audubon-designated Important Bird Area; sightings of bald eagles are common in winter months.

ноикs: 8am to 3:30pm daily; closed Thanksgiving and Christmas

ADDRESS: 1600 N Page Springs Road, Cornville AZ 86325

ADMISSION: no charge PHONE: 928-634-4805

# U.S. FOREST SERVICE



Palatki Heritage Site

Cliff dwelling and pictograph trail, interpreting the prehistoric Sinagua culture. There is a small visitor center with exhibits and bookstore. Reservations are required because the parking lot only has 16 spaces. HOURS: Reservation required;

9:30am to 3:30pm daily; closed Thanksgiving and Christmas Day ADMISSION: fee; Red Rock, Annual, Senior or Access pass.

PHONE: 928-282-3854 web: www.redrockcountry.org

### Honanki Heritage Site

Cliff dwelling with associated rock art, interpreting the prehistoric Sinagua culture. HOURS: 10am to Sundown daily; closed

Thanksgiving and Christmas

ADMISSION: fee; Red Rock, Annual, Senior or

Access pass.

PHONE: 928-282-4119 web: www.redrockcountry.org

### V-V Heritage Site

Rock art site highlighting over 1200 petroglyphs. There is a small visitor center and gift store.

ноик: 9:30am to 3:30pm daily; open Friday-Monday; closed Thanksgiving and Christmas

ADMISSION: fee; Red Rock, Annual, Senior or Access pass.

PHONE: 928-282-4119 web: www.redrockcountry.org

### Ranger Districts

Red Rock District Ranger Station Coconino National Forest

Coconino National Forest PO Box 300, Sedona AZ 86339 928-282-4119

WEB: www.fs.fed.us/r3/coconino

Verde Ranger District Prescott National Forest 300 East Highway 260, Camp Verde AZ 86322 928-567-4121

WEB: www.fs.fed.us/r3/prescott

# YAVAPAI-APACHE

Yavapai-Apache Tourism Department

Information on activities through the Yavapai-Apache Nation. ADDRESS: 355 Middle Verde Road, Camp Verde AZ 86322 PHONE: 928-567-1004

WEB: www.yavapai-apache-nation.com

# HISTORICAL SOCIETIES & MUSEUMS

Camp Verde Historical Society and Museum

Museum displays the rich historical past of the Verde Valley with timeline and exhibits on prehistory, mining, ranching and settlement.

ADDRESS: 435 South Main Street, Camp Verde AZ 86322

PHONE: 928-567-9560

WEB: www.sedona-verdevalleymuseums.org

### Sedona Historical Society & Heritage Museum

This museum highlights Sedona's history of pioneers and settlers from 1870 to 1950. Displays show the lifestyles and works of people who ranched, farmed and worked this area during that time period.

HOURS: 11am to 3pm daily; closed major holidays

ADDRESS: 735 Jordan Road, Sedona AZ 86339

ADMISSION: fee PHONE: 928-282-7038

WEB: www.sedonamuseums.org

# Clemenceau Heritage Museum Displays related to the history of Cottonwood

and the Verde Valley. Photographs, newspapers, letters, maps and other artifacts from the 1870s to the present.

HOURS: Wednesday 9am to noon; Friday to Sunday 11am to 3pm

ADDRESS: 1 North Willard Street, Cottonwood AZ 86326

ADMISSION: no charge PHONE: 928-634-2868

WEB: www.sedona-verdevalleymuseums.org

#### Jerome Mine Museum

This museum depicts Jerome's history from mining day to present time though photographs, books, newspapers, letters, histories, maps, and other artifacts.

HOURS: 9am to 5pm daily ADDRESS: 200 Main Street, Jerome AZ 86331

ADMISSION: fee PHONE: 928-634-5477

WEB: www.jeromehistoricalsociey.org

### CHAMBERS OF COMMERCE

Camp Verde Chamber of Commerce 385 South Main Street,

Camp Verde AZ 86322; 928-567-9294 web: www.campverde.org

Clarkdale Chamber of Commerce PO Box 245, Clarkdale AZ 86324

928-634-8700

WEB: www.clarkdalechamber.com

# Cottonwood Chamber of Commerce

1010 South Main Street, Jnctn 89A and 260 Cottonwood AZ 86326; 928-634-7593 web: www.cottonwood.verdevalley.com

Jerome Chamber of Commerce PO Box K, Jerome AZ 86331 928-634-2900

web: www.jeromechamber.com

# Sedona-Oak Creek Chamber of Commerce

PO Box 478, Sedona AZ 96339 800-288-7336

WEB: www.sedonachamber.com

"Echoes" is provided by Western National Parks Association in cooperation with:



Montezuma Castle National Monument, Montezuma Well and Tuzigoot National Monument

P.O. Box 219, Camp Verde, Az. 86322

Editor: Paul Ollig


Design & Production: Amanda Summers Design, and Paul Ollig

Contributors and Advisors: Kathy Davis, Sherry Wood, Ed Cummins, Karen Hughes, John Reid, Rex Vanderford, Jon Fistler, Skip Larson, Anne Worthington

Masthead art © 2004

Montezuma Castle National Monument Printed on recycled paper with soy inks by the Arizona Daily Sun, Flagstaff, AZ.

Please Recycle



# **TUZIGOOT**

### 

Dawn comes easily to the world — touching upon the mountain ridges and then brightening down into the valleys. As the light comes to this hill above the river, the old walls reflect again a memory of life uncovered from times dust.

rchaeologists with a Civilian Works Administration crew excavated and stabilized the ancestral village in 1933 and built a museum to hold its material story in 1935.

Our present understanding is of hunters passing through this abundant valley perhaps several thousand years ago and then populated before A.D. 1100 by farming peoples who built their way of life on the available resources of land and water.

Although the last word is yet to be written on the goings and comings of these people, we know from our scientific inquiries some clues about the climate of the times. Rainfall is sometimes marginal; the crops may have depleted the soil nutrients after years of planting.

By the time the people of Tuzigoot left the region around A.D.1400 the citadel had housed perhaps 250 people in its hundred rooms. It was the city of its day where people learned to resolve the problems of living life together. And though with more people come more problems, there are also more of the same people to find solutions. There is a creativity of survival and choices threading through the generations that lived here.

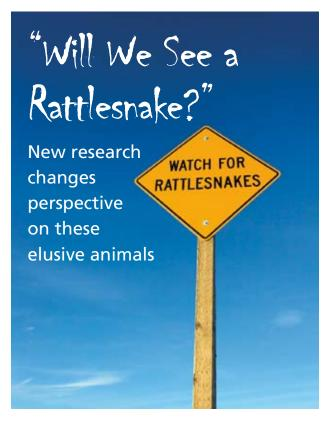
How big was the world they called their own? By the stories of people and artifacts we know the Sinagua traded for shells from the coast and macaws from the south. Where did they go? Depending on our use of the language, "vanished" may come to mean moving on to other resources and other promised lands. The Hopi people of today tell, in their clan stories, of living in places like this before migrating to their present northern mesas.

Why did they leave? Perhaps resources became little and politics too much — or perhaps the Promised Land lay just beyond the horizon.

Enjoy your visit to Tuzigoot and look past the ruins to a time when the best world was on top of a hill made golden by dawns' light.

By John Reid National Park Ranger





The visitor was very concerned and afraid to walk the trail at Montezuma Castle National Monument. "If I go out there, will a rattlesnake chase me down the path?" she asked.

Park Ranger Rex Vanderford reassured the young woman, "Only if you looked like a small mouse or something else to eat and he was hungry!" Rattlesnakes are part of the natural landscape in the Verde Valley and the warmer days of spring signal it is time for these reptiles to leave their dens and begin the search for food.

BiologistErikaNowak of the USGS Science Center in Flagstaff has been studying so-called 'nuisance rattlesnakes' in Arizona's National Monuments and the Grand Canyon for ten years. Her research may help reduce the fear people have for these elusive animals.

When a rattlesnake is sighted near a Park Service Visitor Center, it is captured, weighed,

measured and tagged with a small chip. Park rangers receive special training in handling the snakes so the animal—and the ranger- are not injured.

The snakes are released in areas away from the public and then tracked by the researchers.

### Data Results

In 1994, Nowak decided to focus her work on rattlesnakes

because, "I felt sorry for them. There is a general fear of rattlesnakes but there really hadn't been much research. We needed to learn something about the animal and its behavior."

Some conclusions have been reached after years of collecting data. As a controlled study, Nowak initially released 7 snakes outside Park boundaries, miles from their dens. She observed 7 snakes left in home territory.

The relocated snakes had a higher mortality rate and over half made their way back to their home range. Because of Nowak's research, captured snakes are now moved away from the public but not miles from their dens as they had been in the past. The mortality rate for the animals is much lower and there have been very few times when visitors even see a snake.



Researchers carefully weigh and measure a rattlesnake. The scientists give talks to the public, trying to promote more understanding about this frequently misunderstood animal.

Photo: Robbie Hannawacke

### The Prey Base

In a related study, biologists AJ Monatesti, Justin Schofer and Amy Madara are examining the small rodent populations on the Monuments to determine if there is any correlation between number of snakes and number of small mice, or, the "Prey Base".

"Rodents are the peanuts of the wilderness—everyone wants to eat them!" explained Monatesti. Over a long weekend, he and Madara set no-kill traps protected inside milk cartons to see what small creatures roamed the park. Out of the seven species of small rodents living in the area, "we got them all!"

Part of the research will determine what rattlesnakes are eating and how the small rodent population is affected. The rattlesnakes at Tuzigoot tend to be larger than the snakes at Montezuma Castle; is this because there are more rodents at Tuzigoot and Tavasci Marsh and a continual source of protein? The researchers feel this is a possibility.

### STAY AWAY!

Erika Nowak says it is important for visitors to not approach a rattlesnake if one is sighted. "They are only going to strike at you if they feel threatened in some way. They want to get away from you as quickly as possible!"

Rattlesnakes are a crucial member of the local ecosystem that deserve not only our respect, but our admiration.

# Galloping Gomphotheres: Back from the Ice Age!

Tens of thousands of years before humans entered the Verde Valley, large Ice Age mammals, including mammoths, roamed this area on a never-ending search for the tons of plants they needed to survive. But, before there were mammoths, there were Gomphotheres, a very distant but now

extinct member of the elephant family.

Paleontologist David Gillette of the Museum of Northern Arizona, Flagstaff, says this creature had skin like a modern-day elephant and probably did not have the thick fur of a mammoth or mastodon.

But, notice what is really distinctive about this unique creature? The tusks point down toward the ground rather than curled up like a mammoth's. Why

might its tusks point down? Did this help it clear out grasses he could then eat? Your guess is really as good as anyone's!

Drawing by Diana Rushford

9



The only turtle native to Montezuma Well, Sonora mud turtles are easily spotted basking on logs and swimming around the water's edge. Usually found in streams and ponds set in habitats ranging from low desert to arid woodlands, these turtles have also found a home in the unique aquatic habitat and isolation of the well.

Scientists at Montezuma Well hope a live-capture project can teach us more about the shy Sonora mud turtle while restoring the natural balance of its aquatic home.

Through the years people have released red-eared sliders, a turtle commonly sold in pet stores, into the waters of the well. These aggressive invaders out-compete the smaller, native mud turtles and jeopardize the health of an aquatic ecosystem like no other in the world.

To address this pressing issue and help protect Montezuma Well's fragile ecosystem, the National Park Service is teaming with the USGS Southwest Biological Science Center, the Western National Parks Association, and the Arizona Game and Fish Department to conduct an ambitious project to study the negative impacts of the invasive redeared sliders and relocate them to zoos and public school classrooms outside the park.

To remove the invasive red-eared sliders from the ecosystem, an intensive trapping program is being conducted within Montezuma Well. Using non-lethal baited hoop traps, park scientists hope to capture every red-eared slider in the well, and

as many Sonora mud turtles as possible.

Sliders captured in the traps are removed from the park, while mud turtles are marked, measured and examined to evaluate trends and health in the native turtle population, and are then released back into the well.

Red-eared sliders caught in the hoop traps are "adopted" for use in public displays and school classrooms, with information provided on the biology of the turtles and why they were removed from Montezuma Well. This effort will help educate children and adults about the problems caused by releasing unwanted pets into areas where they do not naturally occur.

During this project, each mud



### MASSEL SANGE SANGE

Montezuma Well's unique habitat provides an ideal home for one of the desert's more peculiar inhabitants, the Sonora mud turtle. The constant supply of warm, fresh water and an abundance of small invertebrates and aquatic insects is all these resilient turtles need to survive and to thrive.

But there is trouble in paradise!



NPS photo



Non-lethal, Baited Hoop Trap

turtle captured will be uniquely marked with notches in the margin of the shell, measured, aged using growth "rings" in the shell (similar to tree rings), and examined to determine the animal's general health and record the presence of shelled eggs. Sliders will be measured in the same manner, except they will be removed from the park. Marking the mud turtles in this way will allow park scientists to estimate and monitor the size of the population, and

determine the extent of movement into and out of the well.

It is hoped that the removal of red-eared sliders from Montezuma Well will aid in restoring balance to one of the most unique ecosystems in the Southwest. It will also ensure that our native Sonora mud turtles will continue to flourish in the warm waters of the well.

By Paul Ollig National Park Ranger



NPS photo

### **Sonora Mud Turtle**

(Kinosternon sonoriense)

- Medium-sized (up to 6 ½ inches long)
- Smooth, high-domed shell
- Uniform light-brown or yellowish-brown color
- Often covered in algae

# Red-eared Slider

(Trachemys scripta)

- 2x larger than native turtles (12+ inches long)
- Flat, oval-shaped shell
- Top of shell marked with map-like stripes
- Red stripe behind eye, body heavily striped



NPS phot

# XESTERN ATIONAL PARK

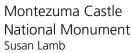
estern National Parks Association was **V** founded in 1938 to aid and promote the educational and scientific activities of the National Park Service. As a nonprofit organization authorized by Congress, we operate visitor center bookstores, produce publications, and support educational programs at more than 63 parks in 11 western states.

### **Bookstore Sales**

Bookstore sales are WNPA's primary source of income and this income is used to support National Park Service interpretive programs.

The following publications, available from WNPA, are recommended for making the most of your visit to the Verde Valley National Monuments in central Arizona.

For our full catalog, visit our visitor center bookstore, or browse online at www.wnpa.org.



This book presents an overview of the early human history at Montezuma Castle and Montezuma Well National Monuments. 16 pages, \$4.95 Deutsch translation: \$5.95


### **Tuzigoot National Monument** Rose Houk

This book presents an overview of the early human history at Tuzigoot National Monument. 16 pages. \$3.95

> Ruins Along The River Carle Hodge

A study of the Sinagua culture in the Verde Valley. Includes Tuzigoot, Montezuma Castle, Montezuma and Well National Monuments. Also

mentioned are Fort Verde, Jerome, Sedona, and the Flagstaff area National Monuments. 48 pages. \$6.95



# The Parks In-Depth

A Past Preserved in Stone: A History

of Montezuma Castle National Monument Josh Protas

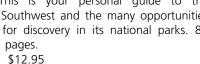
An in-depth administrative history of Montezuma Castle and Montezuma Well National Monuments. Contains historic photographs.


256 pages. \$21.95

New! The Guide to National Parks of

the Southwest Rose Houk

This is your personal guide to the Southwest and the many opportunities for discovery in its national parks. 88 pages.





# Cultures **Southwest**

Those who Came Before: Southwestern Archeology in the National Park System

Robert and Florence Lister

This is an excellent and comprehensive overview of southwestern archeological sites in the National Park System. 184 pages.

### Prehistoric Cultures of the **Southwest Series**

Rose Houk

Each booklet in this five-part series provides an introduction to the evolution, achievements, and lasting legacy of a distinct ancient culture. Please specify Anasazi, Hohokam, Mogollon, Salado, or Sinagua. 16 pages. \$3.95 each. Complete Set \$15.95

### **Field Guides**

50 Common Birds of the Southwest

Richard Cunningham

An easy reference to the more commonly seen bird species of the American Southwest. 64 pages. \$9.95

70 Common Cacti of the Southwest

Pierre Fisher

This perennial best-seller describes and depicts 70 common cacti species of the Southwestern deserts. 80 pages. \$9.95 A Plant Paramed in Street A Mental of

### 50 Common Reptiles and Amphibians of the Southwest

Jonathan Hanson and Roseann Beggy Hanson

color Excellent photographs make identification easy. 64 pages. \$9.95

### Roadside Geology of Arizona Halka Chronic

Explains the spectacular geology of Arizona as seen from a car at specific points along highways throughout the state. 321 pages. \$18.00

## **Maps and Hikes**

### Guide to Indian Country Map

Covers the Four Corners area outlining Indian reservations, national parks and monuments, and geologic features. \$4.95

### Recreational Map of Arizona

Detailed travel map with more than 400 recreational sites and 500 points of interest listed. \$3.95

### New! Sedona Trails Map

Comprehensive list of over 60 selected trails highlighting hiking, camping, mountain bike trails, equestrian trails. Laminated topo map with elevation gains for all trails.

\$11.95

### New! Sedona Hikes

Richard & Sherry Mangum

The Mangums are a prize-winning writing and photography team. They have spent years finding and testing 130 hiking trails for your enjoyment. 254 pages. \$16.95

### PLACING YOUR ORDER

By Phone: We encourage you to order by phone to get publications best suited to your needs. To place an order, please call 928-567-3322, extension 25.

By Mail: Add up the total amount of your order plus shipping cost (see table at right). Include a check payable to Western National Parks Association, or credit card number and expiration date. Visa, Mastercard, and Discover cards accepted. Send order to Western National Parks Association,

P.O. Box 219, Camp Verde, Arizona 86322. Prices and availability subject to change. No international shipments

### **Shipping Costs**

ITEM TOTAL	SHIPPING COST
Up to \$15.00	\$7.50
\$15.01 to \$25.00	\$8.50
\$25.01 to \$50.00	\$9.50
\$50.01 to \$100.00	\$10.50
\$100.01 and up	FREE (within the 48 contiguous states)

## Introducing the **Parks**


Montezuma Castle: A Guide To Discovery: Montezuma Castle, Montezuma Well

A brief and colorful story of Montezuma Castle and Montezuma Well National Monuments. 20 pages. \$1.00

### A Kid's Guide To Exploring Montezuma Castle National Monument Mary Maruca

A colorful children's book that explores the Sinagua culture located in the Verde Valley of central Arizona, including Montezuma Castle and Montezuma

Well National Monuments. 14 pages. \$1.00

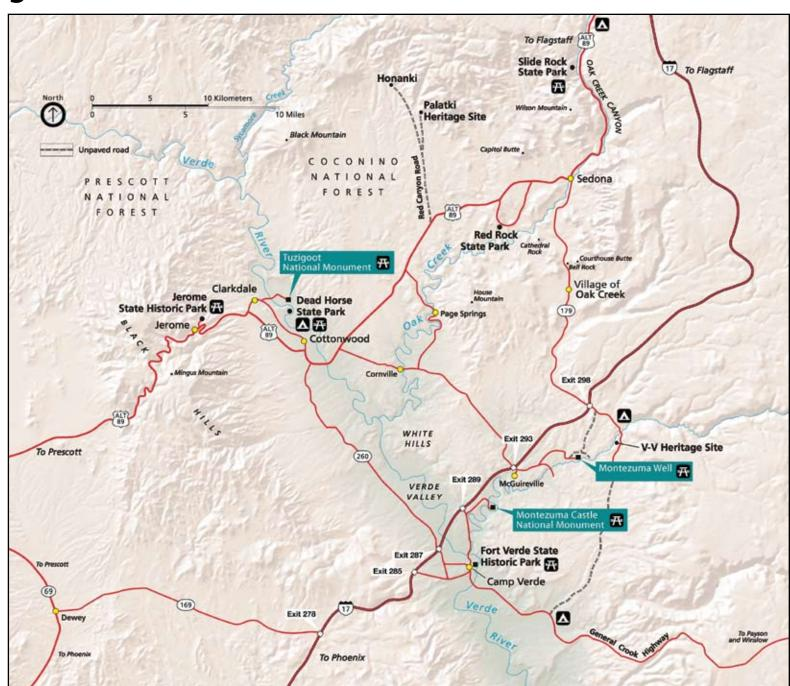


# Montezuma Castle Tuzigoot

National Park Service U.S. Department of the Interior

**Montezuma Castle & Tuzigoot National Monuments** 





# Become a Junior Ranger!

**EXPERIENCE YOUR AMERICA** 



Can you tell a mano from a metate? What kind of lizard was that one you spotted along the trail? How did those people get up into the castle, anyway? If you've ever asked yourself any of these questions, or if you think you know the answer to them, you'd make a great Junior Ranger!

Ask a park ranger at any of the three monuments for a junior ranger booklet -- it's full of activities that will help you explore your national monuments and have fun learning about nature and the people who lived here long ago! When you're done with your booklet, show it to any park ranger. We'll look it over, then swear you in as a Junior Park Ranger for Montezuma Castle and Tuzigoot National Monuments and give you an official badge! You can collect a different badge at any one of 275 different National Parks and Monuments across the country.

Montezuma Castle

SINGER STREET STREET STREET